MINIMUM STANDARD DETAIL REQUIREMENTS FOR ALTA/ACSMNSPS LAND TITLE SURVEYS

(Effective February 23, 20112016)

NOTE - Attention is directed to the fact that the National Society of Professional Surveyors, Inc. (NSPS) is the legal successor organization to the American Congress on Surveying and Mapping (ACSM) and that these 2016 Minimum Standard Detail Requirements for ALTA/NSPS Land Title Surveys are the next version of the former Minimum Standard Detail Requirements for ALTA/ACSM Land Title Surveys.

1. <u>Purpose</u> - Members of the American Land Title Association® (ALTA®) have specific needs, unique to title insurance matters, when asked to insure title to land without exception as to the many matters which might be discoverable from survey and inspection, and which are not evidenced by the public records.

For a survey of real property, and the plat, map or record of such survey, to be acceptable to a title insurance company for the purpose of insuring title to said real property free and clear of survey matters (except those matters disclosed by the survey and indicated on the plat or map), certain specific and pertinent information must be presented for the distinct and clear understanding between the insured, the client (if different from the insured), the title insurance company (insurer), the lender, and the surveyor professionally responsible for the survey.

In order to meet such needs, clients, insurers, insureds, and lenders are entitled to rely on surveyors to conduct surveys and prepare associated plats or maps that are of a professional quality and appropriately uniform, complete and accurate. To that end, and in the interests of the general public, the surveying profession, title insurers and abstracters, the ALTA and the <u>NSPS</u> National Society of Professional Surveyors, Inc. (NSPS) jointly promulgate the within details and criteria setting forth a minimum standard of performance for ALTA/ACSM<u>NSPS</u> Land Title Surveys. A complete <u>20112016</u> ALTA/ACSM<u>NSPS</u> Land Title Survey includes:

- (i) the on-site fieldwork required <u>pursuant to</u> under Section 5-herein,
- (ii) the preparation of a plat or map <u>pursuant to Section 6</u> showing the results of the fieldwork and its relationship to record documents <u>provided to or obtained by the surveyor pursuant to</u> <u>Section 4</u> as required under Section 6 herein,
- (iii) any information from in Table A items herein that may have been requested by negotiated with the client, and
- (iv) the certification outlined in Section 7 herein.

2. <u>Request for Survey</u> - The client shall request the survey or arrange for the survey to be requested, and shall provide a written authorization to proceed from the person or entity responsible for paying for the survey. Unless specifically authorized in writing by the insurer, the insurer shall not be responsible for any costs associated with the preparation of the survey. The request shall specify that an "ALTA/ACSMINSPS LAND TITLE SURVEY" is required and which of the optional items listed in Table A herein, if any, are to be incorporated. Certain properties or interests in real properties, including, but not limited to, marinas, campgrounds, trailer parks, and easements, leased areas leases and other non-fee simple interests areas, may present issues outside those normally encountered on an ALTA/ACSMINSPS Land Title Survey. The scope of work related to surveys of such properties should be discussed with the client, lender and insurer, and agreed upon in writing prior to commencing work on requesting the survey.

Page 1 of 13

Copyright 20112016. All rights reserved.





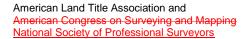


The client may need to secure permission for the surveyor to enter upon the property to be surveyed, adjoining properties, or offsite easements.

3. Surveying Standards and Standards of Care

- A. Effective Date The 20112016 Minimum Standard Detail Requirements for ALTA/ACSMNSPS Land Title Surveys are effective February 23, 20112016. As of that date, all previous versions of the Minimum Standard Detail Requirements for ALTA/ACSM Land Title Surveys are superseded by these standards.
- **B.** Other Requirements and Standards of Practice <u>Some Federal agencies, Many</u> states and some local jurisdictions have adopted statutes, administrative rules and/or ordinances that set out standards regulating the practice of surveying within their jurisdictions. In addition to the standards set forth herein, surveyors shall also conduct their surveys in accordance with all applicable jurisdictional <u>survey</u> requirements and standards of practice. Where conflicts between the standards set forth herein and any such jurisdictional requirements and standards of practice occur, the more stringent shall apply.
- **C.** The Normal Standard of Care Surveyors should recognize that there may be unwritten local, state, and/or regional standards of care defined by the practice of the 'prudent surveyor' in those locales.
- D. Boundary Resolution The boundary lines and corners of any property being surveyed as part of an ALTA/ACSM<u>NSPS</u> Land Title Survey shall be established and/or retraced in accordance with appropriate boundary law principles governed by the set of facts and evidence found in the course of performing the research and <u>fieldwork survey</u>.
- **E. Measurement Standards** The following measurement standards address Relative Positional Precision for the monuments or witnesses marking the corners of the surveyed property.
 - i. "Relative Positional Precision" means the length of the semi-major axis, expressed in feet or meters, of the error ellipse representing the uncertainty due to random errors in measurements in the location of the monument, or witness, marking any corner of the surveyed property relative to the monument, or witness, marking any other corner of the surveyed property at the 95 percent confidence level (two standard deviations). Relative Positional Precision is estimated by the results of a correctly weighted least squares adjustment of the survey.
 - ii. Any boundary lines and corners established or retraced may have uncertainties in location resulting from (1) the availability, condition, history and integrity of reference or controlling monuments, (2) ambiguities in the record descriptions or plats of the surveyed property or its adjoiners, (3) occupation or possession lines as they may differ from the written title lines, or and (4) Relative Positional Precision. Of these four sources of uncertainty, only Relative Positional Precision is controllable, although due to the inherent errors in any measurement, it cannot be eliminated. The magnitude of the first three uncertainties can be projected based on evidence; Relative Positional Precision is estimated using statistical means (see Section 3.E.i. above and Section 3.E.v. below).
 - iii. The first three of these sources of uncertainty must be weighed as part of the evidence in the determination of where, in the surveyor's opinion, the boundary lines and corners of the surveyed property should be located (see Section 3.D. above). Relative Positional Precision is a measure of how precisely the surveyor is able to monument and report those positions; it is not a substitute for the application of proper boundary law principles. A boundary corner or line may have a small Relative Positional Precision because the survey measurements were precise, yet still be in the wrong position (i.e. inaccurate) if it was established or retraced

Page 2 of 13







using faulty or improper application of boundary law principles.

- iv. For any measurement technology or procedure used on an ALTA/ACSMNSPS Land Title Survey, the surveyor shall (1) use appropriately trained personnel, (2) compensate for systematic errors, including those associated with instrument calibration, and (3) use appropriate error propagation and measurement design theory (selecting the proper instruments, geometric layouts, and field and computational procedures) to control random errors such that the maximum allowable Relative Positional Precision outlined in Section 3.E.v. below is not exceeded.
- v. The maximum allowable Relative Positional Precision for an ALTA/ACSMNSPS Land Title Survey is 2 cm (0.07 feet) plus 50 parts per million (based on the direct distance between the two corners being tested). It is recognized that in certain circumstances, the size or configuration of the surveyed property, or the relief, vegetation or improvements on the surveyed property will result in survey measurements for which the maximum allowable Relative Positional Precision may be exceeded. If the maximum allowable Relative Positional Precision is exceeded, the surveyor shall note the reason as explained in Section 6.B.ixx, below.

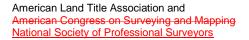
4. Records Research - It is recognized that for the performance of an ALTA/ACSMNSPS Land Title Survey, the surveyor will be provided with appropriate and, when possible, legible data which can be relied upon in the preparation of the survey. The request for an ALTA/ACSMNSPS Land Title Survey shall set forth the current record description of the property to be surveyed or, in the case of an original survey prepared for purposes of locating and describing real property that has not been previously separately described in documents conveying an interest in the real property, the current record description of the parent parcel that contains the property to be surveyed. Complete copies of the most recent title commitment, the current record description of the property to be surveyed (or, in the case of an original survey, the parent parcel), the current record descriptions of adjoiners, any record easements benefiting the property, the record easements or servitudes and covenants burdening the property (all hereinafter referred to collectively as "Record Documents"), documents of record referred to in the Record Documents, documents necessary to ascertain, if possible, the junior/senior relationship pursuant to Section 6.B.vii. below, and any other documents containing desired appropriate information affecting the property being surveyed, and to which the ALTA/ACSM Land Title Survey shall make reference, shall be provided to the surveyor for use in conducting the survey. Reference is made to Section 3.B. above.

In order to complete an ALTA/NSPS Land Title Survey, the surveyor must be provided with complete copies of the most recent title commitment, or if a title commitment is not available, other title evidence satisfactory to the title insurer. In addition the surveyor must be provided with the following:

- (i) The following records established under state statutes for the purpose of imparting constructive notice of matters relating to real property (public records):
 - (a) The current record descriptions of any adjoiners to the property to be surveyed, except where such adjoiners are lots in platted, recorded subdivisions;
 - (b) Any recorded easements benefitting the property;
 - (c) Any recorded easements, servitudes, or covenants burdening the property;
- (ii) Any unrecorded documents affecting the property being surveyed and containing information to which the survey shall make reference, if desired by the client.

Except, however, if the documents outlined above in (i) and (ii) of this section are not provided to the surveyor or if non-public or quasi-public documents are required to complete the survey, the surveyor

Page 3 of 13









For ALTA/ACSM<u>NSPS</u> Land Title Surveys Effective 2/23/2011/2016

shall be required to conduct only that research which is required pursuant to the statutory or administrative requirements of the jurisdiction where the property being surveyed is located and that research (if any) which is negotiated and outlined in the terms of the contract between the surveyor and the client.

5. <u>Fieldwork</u> Field Work - The <u>Se</u>urvey shall be performed on the ground (except as otherwise negotiated pursuant to Table A, Item 15 below, if selected by the client). and The <u>fieldwork</u> field work shall include the following, located to what is, in the surveyor's professional opinion, the appropriate degree of precision based on (a) the planned use of the property, if reported in writing to the surveyor by the client, lender or insurer, or (b) the existing use, if the planned use is not so reported:

A. Monuments

- i. The location, size, character and type and description of any monuments found during the fieldwork, or lines that control the boundaries of the surveyed property.
- ii. The location, size, <u>character</u> and type of any monuments <u>set during the fieldwork, if item 1 of</u> <u>Table A was selected or if otherwise required by applicable jurisdictional requirements and/or</u> <u>standards of practice.</u> found (or set, if Table A, Item 1 is requested by the client, or if otherwise required – see Section 3.B. above) on the boundary of the surveyed property.
- iii. <u>The location, description and character of any lines that control the boundaries of the</u> <u>surveyed property.</u>

B. Rights of Way and Access

- i. The distance from the appropriate corner or corners of the surveyed property to the nearest right of way line, if the surveyed property does not abut a right of way.
- ii. The name of any street, highway or other public or private way abutting the surveyed property, together with and the width and location of the travelled way relative to the nearest boundary line of the surveyed property and the location of each edge of the travelled way including on divided streets and highways. If the documents provided to or obtained by the surveyor pursuant to Section 4 indicate no access from the surveyed property to the abutting street or highway, the width and location of the travelled way need not be located.
- iii. Visible evidence of physical access (<u>e.g.</u> such as, but not limited to, curb cuts, and driveways) to any abutting streets, highways or other public <u>or private</u> ways.
- iv. The location and character of vehicular, pedestrian or other forms of access by other than the apparent occupants of the surveyed property to or across the surveyed property <u>observed in the process of conducting the fieldwork (e.g., including, but not limited to driveways, alleys, private roads, railroads, railroad sidings and spurs, sidewalks, and footpaths) observed in the process of conducting the survey.</u>
- v. Without expressing a legal opinion as to ownership or nature, the location and extent of any potentially encroaching driveways, alleys, and other ways of access from adjoining properties onto the surveyed property observed in the process of conducting the <u>fieldwork survey</u>.
- vi. Where documentation of the width or location of any abutting street, road or highway right of way abutting, on, or crossing the surveyed property, was not disclosed in Record Ddocuments provided to or obtained by the surveyor, or was not otherwise available from the controlling jurisdiction (see Section 6.C.iv. below), the evidence and location of parcel corners on the same side of the street as the surveyed property recovered in the process of conducting the fieldwork which may indicate the location of such right of way lines (e.g., lines of occupation, survey monuments) which might indicate the width or location of such right of way lines.
- vii. Evidence of access to and from waters adjoining the surveyed property, such as paths, boat

Page 4 of 13

Copyright 20112016. All rights reserved.







slips, launches, piers and docks observed in the process of conducting the <u>fieldwork</u> survey, (e.g., paths, boat slips, launches, piers, docks).

C. Lines of Possession, and Improvements along the Boundaries

- i. The character and location of evidence of possession or occupation along the perimeter of the surveyed property, both by the occupants of the surveyed property and by adjoiners, observed in the process of conducting the <u>fieldwork survey</u>.
- ii. <u>Unless physical access is restricted</u>, Tthe character and location of all walls, buildings, fences, and other improvements within five feet of each side of the boundary lines, observed in the process of conducting the <u>fieldwork survey</u>. <u>Trees, bushes, shrubs and other natural vegetation need not be located other than as specified in the contract, unless they are deemed by the surveyor to be evidence of possession pursuant to Section 5.C.i.</u>
- iii. Without expressing a legal opinion as to the ownership or nature of the potential encroachment, the evidence, location and extent of potentially encroaching structural appurtenances and projections observed in the process of conducting the <u>fieldwork survey</u>, <u>(e.g., such as</u> fire escapes, bay windows, windows and doors that open out, flue pipes, stoops, eaves, cornices, areaways, steps, trim, etc.) by or onto adjoining property, or onto rights of way, easements or setback lines disclosed in <u>Record Dd</u>ocuments provided to the surveyor.

D. Buildings

Based on the normal standard of care, <u>The</u> location of <u>all</u> buildings on the surveyed property <u>observed in the process of conducting the fieldwork</u> shown perpendicular to perimeter boundary line(s) and expressed to the appropriate degree of precision.

E. Easements and Servitudes

- i. Evidence of any easements or servitudes burdening the surveyed property, disclosed in the Record Ddocuments provided to or obtained by the surveyor pursuant to Section 4 and observed in the process of conducting the <u>fieldwork survey</u>.
- ii. Evidence of easements, or servitudes or other uses by other than the apparent occupants of the surveyed property not disclosed in the Record Ddocuments provided to the surveyor, but observed in the process of conducting the fieldwork survey if they appear to affect the surveyed property (e.g., such as those created by roads; drives, sidewalks, paths and other ways of access; utility service lines; rights of way; water courses; ditches; drains; telephone, fiber optic lines, or electric lines; or water, sewer, oil or gas pipelines on or across the surveyed property and on adjoining properties). if they appear to affect the surveyed property.
- iii. Surface indications of underground easements or servitudes on or across the surveyed property observed in the process of conducting the <u>fieldwork survey (e.g. utility cuts, vent pipes, filler pipes)</u>.
- iv. Evidence of use of the surveyed property by other than the apparent occupants observed in the process of conducting the survey. Evidence on or above the surface of the surveyed property observed in the process of conducting the fieldwork, which evidence may indicate utilities located on, over or beneath the surveyed property. Examples of such evidence include pipeline markers, manholes, valves, meters, transformers, pedestals, clean-outs, utility poles, overhead lines and guy wires.
- F. Cemeteries

As accurately as the evidence permits, the <u>location perimeter</u> of cemeteries, <u>gravesites</u>, and <u>burial grounds</u>, and the location of isolated gravesites not within a cemetery or burial ground, (i) disclosed in the <u>Record Dd</u>ocuments provided to <u>or obtained by</u> the surveyor, or (ii) observed in the process of conducting the <u>fieldwork survey</u>.

Page 5 of 13





G. Water Features

- i. The location of springs, together with the location of ponds, lakes, streams, and rivers, canals, ditches, marshes and swamps bordering on, or running through, or outside, but within five feet of the perimeter boundary of, the surveyed property, observed during the process of conducting the fieldwork survey. See Table A, Item 19 for wetlands locations.
- ii. The location of any water <u>feature forming a</u> boundary <u>of en</u> the surveyed property. The attribute(s) of the water feature located (e.g. top of bank, edge of water, high water mark, <u>etc.</u>) should be congruent with the boundary as described in the record description or, in the case of an original survey, in the new description. (See Section 6.B.vi. below).

6. <u>Plat or Map</u> - A plat or map of an ALTA/ACSMNSPS Land Title Survey shall show the following information. Where dimensioning is appropriate, dimensions shall be in accordance with the appropriate standard of care annotated to what is, in the surveyor's professional opinion, the appropriate degree of precision based on (a) the planned use of the property, if reported in writing to the surveyor by the client, lender or insurer, or (b) existing use, if the planned use is not so reported.

- A. The evidence and locations gathered, and the monuments and lines located during the fieldwork <u>pursuant to</u> as outlined in Section 5 above, with accompanying notes if deemed necessary by the surveyor or as otherwise required as specified below.
- B. Boundary, Descriptions, Dimensions and Closures
 - The current record description of the surveyed property, and any new description of the surveyed property that was prepared in conjunction with the survey, including a statement explaining why the new description was prepared. Preparation of a new description should be avoided unless deemed necessary or appropriate by the surveyor and insurer. Preparation of a new description should also generally be avoided when the record description is a lot or block in a platted, recorded subdivision.
 (a) The surrent record description of the surveyed property or

(a) The current record description of the surveyed property or,

(b) In the case of an original survey, the current record description of the parent tract that contains the surveyed property.

- ii. Any new description of the surveyed property that was prepared in conjunction with the survey, including a statement explaining why the new description was prepared. Except in the case of an original survey, preparation of a new description should be avoided unless deemed necessary or appropriate by the surveyor and insurer. Preparation of a new description should also generally be avoided when the record description is a lot or block in a platted, recorded subdivision. Except in the case of an original survey, if a new description is prepared, a note shall be provided stating (a) that the new description describes the same real estate as the record description or, if it does not, (b) how the new description differs from the record description. The location and description of any monuments, lines or other evidence that control the boundaries of the surveyed property or that were otherwise relied upon in establishing or retracing the boundaries of the surveyed property, and the relationship of that evidence to the surveyed boundary. In some cases, this will require notes on the plat or map.
- iii. <u>The point of beginning, the remote point of beginning or point of commencement (if applicable) and Aa</u>ll distances and directions identified in the record description of the surveyed property (and in the new description, if one was prepared). Where a measured or calculated dimension differs from the record by an amount deemed significant by the surveyor, such dimension shall be shown in addition to, and differentiated from, the

Page 6 of 13

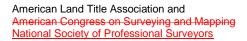




corresponding record dimension. <u>All dimensions shown on the survey and contained in any</u> <u>new description shall be ground dimensions unless otherwise noted.</u>

- iv. The directional, distance and curve data necessary to compute a mathematical closure of the surveyed boundary. A note if the record description does not mathematically close. The basis of bearings and, when where it differs from the record basis, the difference.
- v. The remainder of any recorded lot or existing parcel, when the surveyed property is composed of only a portion of such lot or parcel, shall be graphically depicted. Such remainder does not need <u>not to</u> be included as part of the actual survey, except to the extent necessary to locate the lines and corners of the surveyed property, and it need not be fully dimensioned or drawn at the same scale as the surveyed property.
- vi. When the surveyed property includes a <u>title line defined by a</u> water boundary, a note on the face of the plat or map noting the date the boundary was measured, which attribute(s) of the water feature was/were located, and the caveat that the boundary is subject to change due to natural causes and that it may or may not represent the actual location of the limit of title. When the surveyor is aware of natural or artificial realignments or changes in such boundaries, the extent of those changes and facts shall be shown or explained.
- vii. The relationship of the boundaries of the surveyed property with its adjoiners (i.e., e.g., contiguity, gaps, or overlaps) with its adjoiners, where ascertainable from Record Ddocuments provided to or obtained by the surveyor pursuant to Section 4 and/or from field evidence gathered during the process of conducting the fieldwork survey of the property being surveyed. If the surveyed property is composed of multiple parcels, the extent of any gaps or overlaps between those parcels shall be identified. Where gaps or overlaps are identified, the surveyor shall, prior to or upon delivery preparation of the final plat or map, disclose this to the insurer and client for determination of a course of action concerning junior/senior rights.
- **viii.** When, in the opinion of the surveyor, the results of the survey differ significantly from the record, or if a fundamental decision related to the boundary resolution is not clearly reflected on the plat or map, the surveyor shall explain this information with notes on the face of the plat or map.
- ix. <u>The location of all buildings on the surveyed property, located pursuant to Section 5.D.,</u> <u>dimensioned perpendicular to those perimeter boundary lines that the surveyor deems</u> <u>appropriate (e.g., where potentially impacted by a setback line) and/or as requested by the</u> client, lender or insurer.
- x. A note on the face of the plat or map explaining the site conditions that resulted in a Relative Positional Precision that exceeds the maximum allowed-<u>under pursuant to</u> Section 3.E.v.-of these standards.
- xi. A note on the face of the plat or map identifying what areas, if any, on the boundaries of the surveyed property, physical access within five feet was restricted (See Section 5.C.ii.).
- **xii.** A note on the face of the plat or map identifying the <u>source of the</u> title commitment/policy number, or other title evidence provided pursuant to Section 4, and the effective date and the name of the insurer of same for any title work provided to the surveyor.
- C. Easements, Servitudes, Rights of Way, Access and Documents
 - i. The <u>location</u>, width and recording information of all plottable rights of way, easements and servitudes burdening and benefitting the property surveyed, as evidenced by Record Ddocuments which have been provided to or obtained by the surveyor pursuant to Section 4.
 - ii. A <u>summary of all note regarding any</u> rights of way, easements or <u>and servitudes burdening</u> the property surveyed and identified in the title evidence provided to or obtained by the

Page 7 of 13









surveyor pursuant to Section 4. Such summary shall include the record information of each such right of way, easement or servitude, a statement indicating whether or not it is shown on the plat or map, evidenced by a Record Document which has been provided to the surveyor and a related note if:

- (a) the location of which cannot be determined from the record document; or
- (b) of which there was no observed evidence at the time of the fieldwork survey; or
- (c) that it is a blanket easement; or
- (d) that it is not on, or does not touch, the surveyed property; or
- (e) that it limits access to an otherwise abutting right of way; or in
- (f) the documents are illegible; or
- (g) the surveyor has information indicating that it may have been released or otherwise terminated.

in cases where the surveyed property is composed of multiple parcels, indicate which of such parcels the various rights of way, easements, and servitudes cross or touch.

- iii. A note if no physical access to a public way was observed in the process of conducting the <u>fieldwork survey</u>.
- iv. The <u>locations and widths</u> of <u>abutting</u>-rights of way <u>abutting or crossing the surveyed property</u>, and the source of such information (a) where available from the controlling jurisdiction or (b) where disclosed in <u>Record Dd</u>ocuments provided to <u>or obtained by</u> the surveyor <u>pursuant to</u> <u>Section 4</u>.
- v. The identifying titles of all recorded plats, filed maps, right of way maps, or similar documents which the survey represents, wholly or in part, with their recording or filing data.
- vi. For non-platted adjoining land, names and recording data identifying adjoining tracts owners according to current public records. For platted adjoining land, the recording data of the subdivision plat.
- vii. Platted setback or building restriction lines which appear on recorded subdivision plats or which were disclosed in Record Ddocuments provided to or obtained by the surveyor.

D. Presentation

- i. The plat or map shall be drawn on a sheet of not less than 8 ½ by 11 inches in size at a legible, standard engineering scale, with that scale clearly indicated in words or numbers and with a graphic scale. When recordation or filing of a plat or map is required by law, such plat or map shall be produced in recordable form. The boundary of the surveyed property drawn in a manner that distinguishes it from other lines on the plat or map. A north arrow (with north to the top of the drawing when practicable), a legend of symbols and abbreviations, and a vicinity map showing the property in reference to nearby highway(s) or major street intersection(s).
- ii. Supplementary or detail diagrams when necessary The plat or map shall include:
 - (a) The boundary of the surveyed property drawn in a manner that distinguishes it from other lines on the plat or map.
 - (b) If no buildings were observed on the surveyed property in the process of conducting the fieldwork, a note stating *"No buildings observed."*
 - (c) A north arrow (with north to the top of the drawing when practicable).
 - (d) A legend of symbols and abbreviations.
 - (e) A vicinity map showing the property in reference to nearby highway(s) or major street intersection(s).
 - (f) Supplementary or detail diagrams when necessary.
 - (g) Notes explaining any modifications to Table A items and the nature of any additional

Page 8 of 13

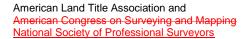








Table A items (e.g., 21(a), 21(b), 21(c)) that were negotiated between the surveyor and client.

- (h) The surveyor's project number (if any), and the name, registration or license number, signature, seal, street address, telephone number, company website and email address (if any) of the surveyor who performed the survey.
- (i) The date(s) of any revisions made by said surveyor.
- (j) Sheet numbers where the plat or map is composed of more than one sheet
- (k) The caption "ALTA/NSPS Land Title Survey."
 iii When recordation or filing of a plat or map is required by law, such plat or map shall be produced in recordable form. If there are no visible buildings on the surveyed property, a note stating "No buildings existing on the surveyed property" shall appear on the face on the survey.
- iv. The surveyor's project number (if any), and the name, registration or license number, signature, seal, street address, telephone number, and email address of the surveyor who performed the survey. The date(s) of any revisions made by said surveyor.
- v. Sheet numbers where the plat or map is composed of more than one sheet.
- vi. The caption "ALTA/ACSM Land Title Survey."

Certification - The plat or map of an ALTA/ACSMNSPS Land Title Survey shall bear only the 7. following certification, unaltered, except as may be required pursuant to Section 3.B. above:

To (name of insured, if known), (name of lender, if known), (name of insurer, if known), (names of others as negotiated with the client):

This is to certify that this map or plat and the survey on which it is based were made in accordance with the 20112016 Minimum Standard Detail Requirements for ALTA/ACSMNSPS Land Title Surveys, jointly established and adopted by ALTA and NSPS, and includes Items of Table A thereof. The fieldwork field work was completed on ____ [date].

(Surveyor's signature, printed name and seal with Date of Plat or Map: Registration/License Number)

Deliverables - The surveyor shall furnish copies of the plat or map of survey to the insurer and 8. client, and as otherwise negotiated with the client. Hard copies shall be on durable and dimensionally stable material of a quality standard acceptable to the insurer. A digital image Digital copies of the plat or map may be provided in addition to, or in lieu of, hard copies pursuant to in accordance with the terms of the contract. When required by law or requested by the client, the plat or map shall be produced in recordable form and recorded or filed in the appropriate office or with the appropriate agency.

Page 9 of 13



AMERICAN LAND TITLE ASSOCIATION



TABLE A

OPTIONAL SURVEY RESPONSIBILITIES AND SPECIFICATIONS

NOTE: The <u>twenty (20)</u> items of Table A <u>may must</u> be negotiated between the surveyor and client. <u>Any</u> <u>additional items negotiated between the surveyor and client shall be identified as 21(a), 21(b), etc. and</u> <u>explained pursuant to Section 6.D.ii.(g)</u>. Notwithstanding Table A Items 5 and 11(b), if an engineering design survey is desired as part of an ALTA/ACSM<u>NSPS</u> Land Title Survey, such services should be negotiated under Table A, Item <u>22 21</u>.

If checked, the following optional items are to be included in the ALTA/<u>NSPS</u> LAND TITLE SURVEY, except as otherwise qualified (see note above):

- 1. _____ Monuments placed (or a reference monument or witness to the corner) at all major corners of the boundary of the property, unless already marked or referenced by existing monuments or witnesses in close proximity to the corner.
- 2. _____ Address(es) <u>of the surveyed property</u> if disclosed in Record Ddocuments <u>provided to the</u> <u>surveyor</u>, or observed while conducting the <u>fieldwork</u> survey.
- 3. _____ Flood zone classification (with proper annotation based on federal Flood Insurance Rate Maps or the state or local equivalent) depicted by scaled map location and graphic plotting only.
- 4. Gross land area (and other areas if specified by the client).
- 5. _____ Vertical relief with the source of information (e.g. ground survey or aerial map), contour interval, datum, and originating benchmark identified.
- 6. (a) <u>If set forth in a zoning report or letter provided to the surveyor by the client, list the</u> <u>current zoning classification, setback requirements, the height and floor space area</u> <u>restrictions, and parking requirements. Identify the date and source of the report or letter.</u> <u>Current zoning classification, as provided by the insurer,</u>
 - (b) If the zoning setback requirements are set forth in a zoning report or letter provided to the surveyor by the client, and if those requirements do not require an interpretation by the surveyor, graphically depict the building setback requirements. Identify the date and source of the report or letter. Current zoning classification and building setback requirements, height and floor space area restrictions as set forth in that classification, as provided by the insurer, If none, so state.
- 7. (a) Exterior dimensions of all buildings at ground level.
 - (b) Square footage of:
 - (1) exterior footprint of all buildings at ground level.

Page 10 of 13

Copyright 20112016. All rights reserved.







_____ (2) other areas as specified by the client.

- (c) Measured height of all buildings above grade at a location specified by the client. If no location is specified, the point of measurement shall be identified.
- 8. _____ Substantial features observed in the process of conducting the <u>fieldwork survey</u> (in addition to the improvements and features required <u>pursuant to under</u> Section 5 above) (e.g., such as parking lots, billboards, signs, swimming pools, landscaped areas, substantial areas of refuse) otc.
- 9. <u>Striping, nN</u>umber and type (e.g. <u>disabled handicapped</u>, motorcycle, regular<u>and other</u> <u>marked specialized types</u> otc.) of <u>clearly identifiable</u> parking spaces <u>on surface in</u> parking areas, lots and <u>in parking</u> structures. <u>Striping of clearly identifiable parking spaces on</u> <u>surface parking areas and lots.</u>
- 10. (a) <u>As designated by the client, a Dd</u>etermination of the relationship and location of certain division or party walls designated by the client with respect to adjoining properties (client to obtain necessary permissions).
 - (b) <u>As designated by the client, a Dd</u>etermination of whether certain walls designated by the client are plumb (client to obtain necessary permissions).
- 11. Location of utilities (representative examples of which are listed below) existing on or serving the surveyed property as determined by:

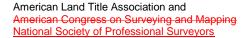
. (b) O

- observed evidence collected pursuant to Section 5.E.iv. together with
- evidence from plans <u>requested by the surveyor and</u> obtained from utility companies, or provided by client <u>(with reference as to the sources of information)</u>, and
- markings requested by the surveyor pursuant to an 811 utility locate or similar request by utility companies and other appropriate sources (with reference as to the source of information).

Representative examples of such utilities include, but are not limited to:

- Railroad tracks, spurs and sidings;
- Manholes, catch basins, valve vaults and other surface indications of subterranean uses;
- Wires and cables (including their function, if readily identifiable) crossing the surveyed property, and all poles on or within ten feet of the surveyed property. Without expressing a legal opinion as to the ownership or nature of the potential encroachment, the dimensions of all encroaching utility pole crossmembers or overhangs; and
- Utility company installations on the surveyed property.

Page 11 of 13







For ALTA/ACSM<u>NSPS</u> Land Title Surveys Effective 2/23/2011/2016

Note to the client, insurer and lender - With regard to Table A, item 11(b), source information from plans and markings will be combined with observed evidence of utilities pursuant to Section 5.E.iv. to develop a view of these the underground utilities. However, lacking excavation, the exact location of underground features cannot be accurately, completely and reliably depicted. In addition, in some jurisdictions, 811 or other similar utility locate requests from surveyors may be ignored or result in an incomplete response, in which case the surveyor shall note on the plat or map how this affected the surveyor's assessment of the location of the utilities. Where additional or more detailed information is required, the client is advised that excavation and/or a private utility locate request may be necessary.

- 12. <u>As specified by the client</u>, Governmental Agency survey-related requirements as specified by the client, <u>(e.g.</u> such as for HUD surveys, and surveys for leases on Bureau of Land Management managed lands).
- 13. _____ Names of adjoining owners of platted lands according to current public-tax records. If more than one owner, identify the first owner's name listed in the tax records followed by <u>"et al."</u>
- 14. <u>As specified by the client, </u><u>D</u>distance to the nearest intersecting street as specified by the client.
- 15. _____ Rectified orthophotography, photogrammetric mapping, <u>remote sensing</u>, airborne/mobile laser scanning and other similar products, tools or technologies as the basis for the showing the location of certain features (excluding boundaries) where ground measurements are not otherwise necessary to locate those features to an appropriate and acceptable accuracy relative to a nearby boundary. The surveyor shall (a) discuss the ramifications of such methodologies (e.g. the potential precision and completeness of the data gathered thereby) with the insurer, lender and client prior to the performance of the survey and, (b) place a note on the face of the survey explaining the source, date, precision and other relevant qualifications of any such data.
- 16. <u>Observed e</u>*E*vidence of <u>recent current</u> earth moving work, building construction or building additions <u>observed in the process of conducting the fieldwork</u>.
- 17. _____ Proposed changes in street right of way lines, if <u>such</u> information is <u>made</u> available to the <u>surveyor from by</u> the controlling jurisdiction. <u>Observed eE</u>vidence of recent street or sidewalk construction or repairs <u>observed in the process of conducting the fieldwork</u> <u>survey</u>.
- 18. _____ Observed evidence of site use as a solid waste dump, sump or sanitary landfill.

Pursuant to the If there has been a field delineation of wetlands conducted by a qualified specialist hired by the client, the surveyor shall locate any delineation markers observed in the process of conducting the fieldwork and show them on the face of the plat or map. If no markers were observed, the surveyor shall so state.

Page 12 of 13

Copyright 20112016. All rights reserved.





American Land Title Association® (ALTA®) American Congress on Surveying and Mapping National Society of Professional Surveyors

For ALTA/ACSM<u>NSPS</u> Land Title Surveys Effective 2/23/2011/2016

19. <u>Location of wetland areas as delineated by appropriate authorities.</u>

- 20. Locate improvements within Include any plottable offsite (i.e., appurtenant) easements or servitudes benefitting the surveyed property that are disclosed in the Record Definition of the surveyed property that are disclosed in the Record Definition of the surveyer or obtained by the surveyer as a part of the survey pursuant to Sections 5 and 6 (and applicable selected Table A items) and that are observed in the process of conducting the survey (client to obtain necessary permissions).
 - (b) Monuments placed (or a reference monument or witness to the corner) at all major corners of any offsite easements or servitudes benefitting the surveyed property and disclosed in Record Documents provided to the surveyor (client to obtain necessary permissions).
- <u>20</u>. Professional Liability Insurance policy obtained by the surveyor in the minimum amount of \$______ to be in effect throughout the contract term. Certificate of Insurance to be furnished upon request, <u>but this item shall not be addressed on the face of the plat or map.</u>

21.

Adopted by the Board of Governors, American Land Title Association, on <u>October 13, 2010 8, 2015</u>. American Land Title Association, 18<u>0028 L M</u>St., N.W., Suite 705300S, Washington, D.C. 20036<u>-5828</u>.

Adopted by the Board of Directors, National Society of Professional Surveyors, on November 15, 2010 October 9, 2015.

National Society of Professional Surveyors, Inc., a member organization of the American Congress on Surveying and Mapping, 6 Montgomery Village Avenue, Suite 403, Gaithersburg, MD 20879 5119 Pegasus Court, Suite Q, Frederick, MD 21704.

Page 13 of 13



